

TOWN OF CALEDON **PLANNING** RECEIVED

March 28, 2024

10M ENVIRONMENTAL 'A' BUFFER PLANTING CALCULATIONS:

TREES / SHRUBS TOTAL TREES (5m O.C.): 1,740 TOTAL SHRUBS (1m O.C.):

CALCULATION PROVIDED 30 X (25/m2) 1,740 X (1/m2)

REFERENCE

COMMON NAME

LEGACY SUGAR MAPLE

SHADEMASTER HONEY-LOCUST

ALLEGHENY SERVICEBERRY

BLUE COLORADO SPRUCE

EASTERN WHITE PINE

BROADLEAF EVERGREENS BLONDY EUONYMUS

ARCADIA JUNIPER

ARCTIC FIRE DOGWOOD

DART'S GOLD NINEBARK GRO-LOW FRAGRANT SUMAC

SILVER EDGE DOGWOOD

STELLA D'ORO DAYLILY

SEE SHEET D-I FOR MASTER PLANT LIST

AUTUMN JOY SEDUM

PATRIOT HOSTA

KARLEY ROSE FOUNTAIN GRASS

KARL FOERSTER FEATHER REED GRASS

GOLDFLAME SPIREA

PERENNIALS AND GRASSES

RED RUGOSA ROSE BLUE ARCTIC WILLOW

CONIFEROUS SHRUBS

DENSE YEW

DECIDUOUS SHRUBS

BLOODGOOD LONDON PLANETREE

PLANT LIST

DECIDUOUS TREES

TULIP TREE

WHITE OAK

BASSWOOD

ORNAMENTAL TREES

CONIFEROUS TREES

WHITE FIR

EASTERN REDBUD

CHANTICLEER PEAR

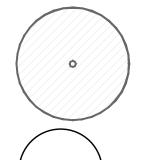
MARMO MAPLE RED MAPLE

MAIDENHAIR TREE

VALLEY FORGE ELM ACCOLADE ELM


COVERAGE (m2) 1,740 (PROVIDED COVERAGE) 2,490 m2

LEGEND



REFERENCE PLAN

EXISTING TREES TO REMAIN



DECIDUOUS TREES




SHRUB PLANTING




BASE INFORMATION OBTAINED ELECTRONICALLY FROM ____(JOB NO. -----; TEL.-----)

V2.	MAR 12 2024	ISSUED FOR 30% LANDSCAPE PLANS - OPA / ZBA	AV/ ED
V1.	FEB 24 2021	ISSUED FOR FIRST SUBMISSION	RS/ LK
no.	date	version	by

All information hereon to be checked and verified at the site and any discrepancies must be reported to and clarified by the landscape architect before commencing work. All drawings, specifications, details, digital information, etc., prepared by the landscape architect are instruments of service and as such are his property and must be returned at his request.





4 416 444 5201

www.budrevics.com

project SP No. PRE-20-0096 PROPOSED INDUSTRIAL

DEVELOPMENT 12862 & 12668 DIXIE ROAD CALEDON, ONTARIO QUADREAL PROPERTY GROUP &

TRIBAL PARTNERS CANADA INC. drawing

scale*

BUFFER 'A' LANDSCAPE PLAN

1:400

date JANUARY 4 , 2021

drawn KM file 3415 B1 V2-240312 project no. 3415

sheet no.

*NOTED SCALE IS APPLICABLE ONLY WHEN PRINTED ON ARCH D (24"x36") SIZE SHEET